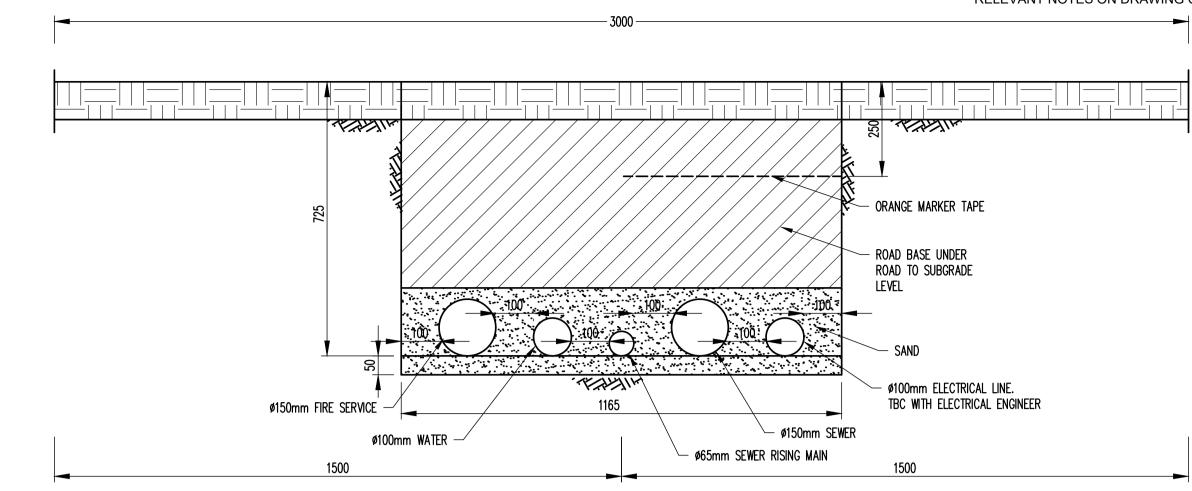
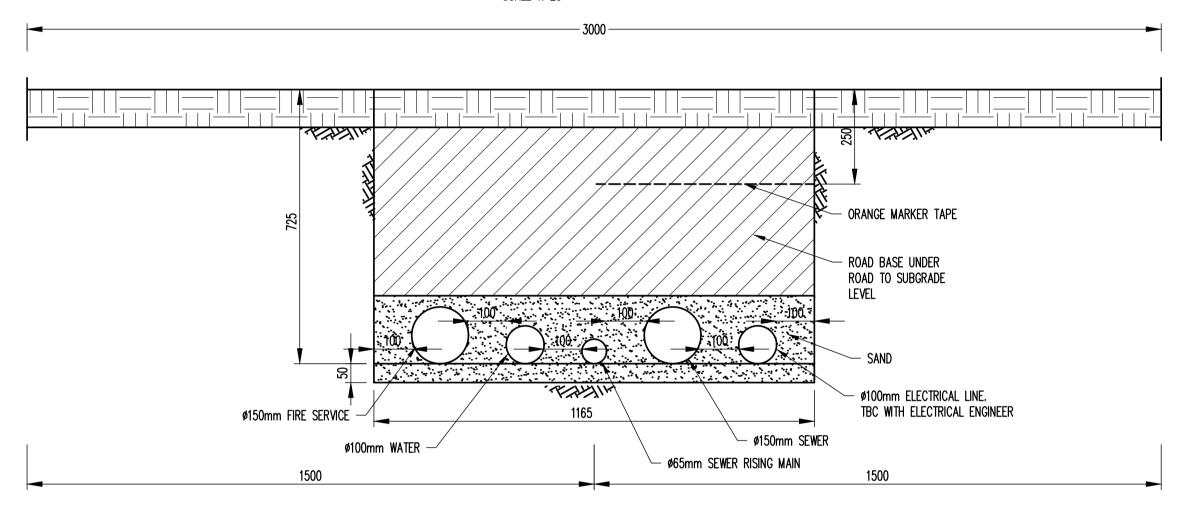
THIS DRAWING TO BE READ IN CONJUNCTION WITH ALL **RELEVANT NOTES ON DRAWING C201** 



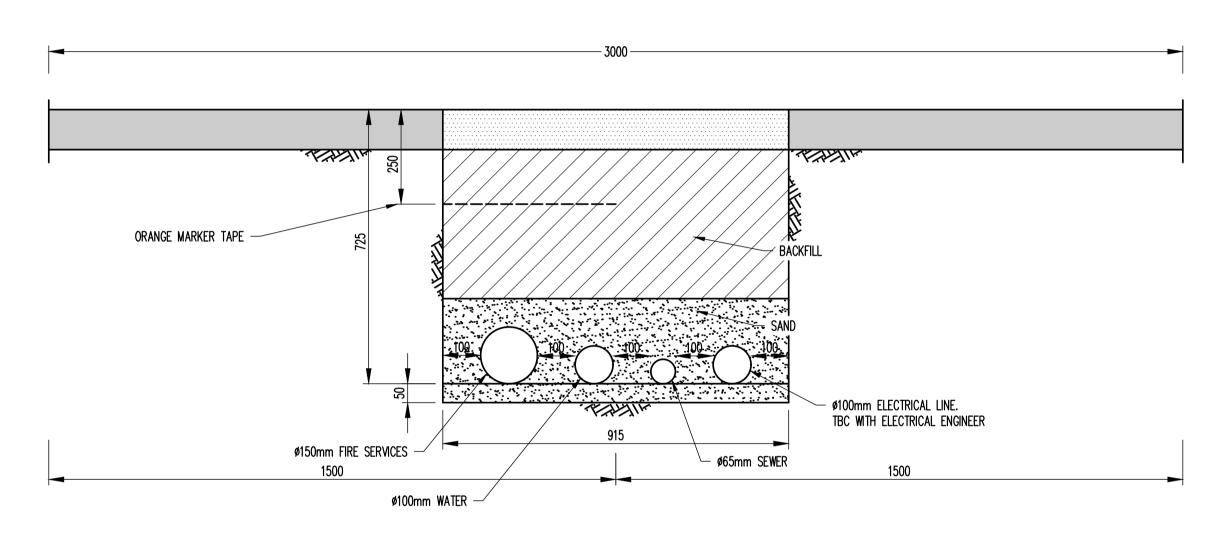
STRIP VEGETATION — STORE AND REINSTATE STRIP TOPSOIL, STOCKPILE AND BACKFILL WITH REPLACE ON EXCAVATED MATERIAL. COMPLETION OF BACKFILLING COMPACT TO 95% MMDD - Ø150mm FIRE SERVICES ø100mm RECYCLED -WATER RISING MAIN

SHARED RECYCLED WATER AND FIRE SERVICES TRENCH IN EXISTING DISTURBED AREA (SECTION 1)

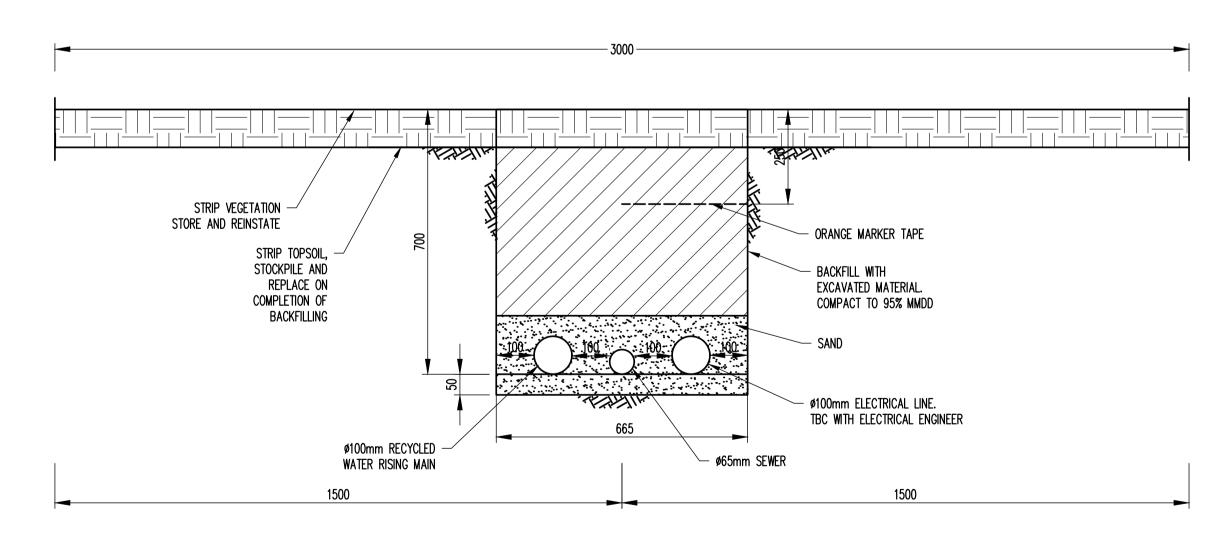




SHARED WATER, SEWER, FIRE AND ELECTRICAL SERVICES TRENCH IN EXISTING DISTURBED AREA (SECTION 3) SCALE 1: 20



SHARED WATER, SEWER, FIRE AND ELECTRICAL SERVICES TRENCH IN EXISTING DISTURBED AREA (SECTION 4)



SHARED RECYCLED WATER, SEWER AND ELECTRICAL SERVICES TRENCH IN EXISTING DISTURBED AREA (SECTION 5) SCALE 1: 20

Eng Draft Date Rev Description

CONSTRUCTION METHODOLOGY FOR INSTALLATION OF MAINS IN GRASSED AREAS TO PRESERVE ECOLOGICAL CONDITIONS

CAREFULLY REMOVE EXISTING SODS FROM THE AREA TO BE DISTURBED BY FOLDING THEM OUT TO THE WORKS EXTENT. ONLY REMOVE SODS TO SUIT EXTENT OF WORKS FOR THAT DAY.

INSTALL PIPEWORK OVER EXTENT OF WORKS FOR THAT DAY. BACKFILL AND COMPACT. MOISTEN SOILS OVER DISTURBED AREA AND CAREFULLY FOLD BACK SODS TO REINSTATE DISTURBED AREA.

Eng Draft Date Rev Description

Rev Description

4. ENSURE DISTURBED AREAS ARE MONITORED, WATERED AND CONSOLIDATED IN ACCORDANCE WITH AGREED MANAGEMENT STRATEGY WITH NATIONAL PARKS.

Eng Draft Date



SELWYN SNOW RESORT -VISITOR CENTRE

DETAILS

Scale : A1	Drawn		Authorised	
Scale . AT	Diawii		Authorised	
NTS	MV			
Job No		Drawing No		Revision
209064		C250		
209004		<b>CZ50</b>		G
Plot File Created: Feb 1	19, 2021 -	10:42am		

A1		) 		/ 8	9 10			
F	FOR TENDER	CP	MV	18.12.20				Proje
E	FOR TENDER	CP	MV	16.12.20				
D	FOR TENDER REVIEW	CP	EM	14.12.20				
С	FOR DEVELOPMENT APPLICATION	CP	EM	18.11.20				
В	DA FOR REVIEW	CP	EM	29.10.20				
Δ	DA FOR REVIEW	CP	FM	23 10 20	C FOR CONSTRUCTION	D FM	18 02 21	1 /